

GPM.NASA.GOV / EDUCATION

TWITTER.COM / NASA\_RAIN

FACEBOOK.COM / NASA.RAIN

Name- Date- Period-

## **Water in the Biosphere Student Capture Sheet**

### **Guiding Questions**

What is the biosphere? Is there water in the biosphere right now? How do you know? How is the biosphere an important part of the water cycle?

#### **Engage**

1.	Record l	how many	living	things	you	can ol	bserve	in one	minute.

2.	The biosphere is	
3.	Prediction: Water ispresent) in the biosphere today.	(not present, somewhat present, highly

**Explore** Circle the land cover you determined based on the classification key.

### **General Water Requirements for Plants**

High	Medium	Low	Very Low
Cultivated Agriculture  Cultivated Non- Agriculture  Wetland	Deciduous Forest  Deciduous Shrubland  Grassland  Forb Community	Evergreen Forest Evergreen Shrubland	Urban Barren Land Open Water



GPM.NASA.GOV / EDUCATION

TWITTER.COM / NASA\_RAIN

FACEBOOK.COM / NASA.RAIN

## Other Observations of Signs of Life











Tracks

Scat

Fur, feathers, bones

Animal homes

Nests

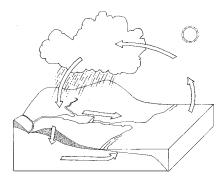
More signs:

## **Explain**

Based on the data you collected, water ispresent, highly present) in the biosphere today.	(not present, somewhat

#### **Evaluate**

Label the parts of the water cycle that involve the biosphere and describe how the biosphere is an important part of the water cycle.







GPM.NASA.GOV / EDUCATION

TWITTER.COM / NASA\_RAIN

FACEBOOK.COM / NASA.RAIN

## **Land Cover Classification Key**

(adapted from the GLOBE Program's MUC Field Guide)

1a. Site is Developed (used by humans for buildings, farms, sports fields, etc.)	Go to 2
1b. Site is Natural – not used by humans (forest, pond, meadow, etc.)	Go to 4

2a. Site has been built on with homes, stores, roads, etc. more than 40%

2b. Plants, grass, crops cover more than 60%

Go to 3

3a. Fields of crops, orchard trees or sod for grassCultivated Agriculture3b. Sports, field, golf courses, parksCultivated Non-Agriculture

4a. There is little or no vegetation (plants)- may be no growth or surface water

4b. Vegetation is present

Go to 5

5a. Site is land with little vegetationBarren Land5b. Site has water like a river, lake or pondOpen Water

6a. Land is saturated with water some or most of the year

6b. Land is not saturated with water some or most of the year

Go to 7

7a. More than 60% is woody vegetation (with bark like trees or shrubs)

7b. More than 60% ground cover is herbaceous (plants have no bark like grasses and flowers)

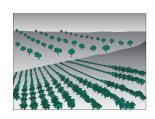
Go to 8

Go to 11

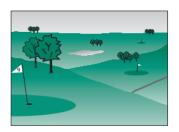
#### Urban



**Cultivated Agriculture** 



**Cultivated Non-Agriculture** 



Barren Lnd





Open Water







GPM.NASA.GOV / EDUCATION

TWITTER.COM / NASA\_RAIN

FACEBOOK.COM / NASA.RAIN

8a. Trees taller than 5 meters cover more than 40% of the sky Go to 9 8b. Trees shorter than 5 meters cover more than 40% of the ground Go to 10

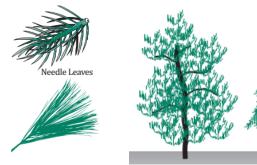
9a. More than 50% of the trees are evergreen (keep leaves or needles all year) **Evergreen Forest** 9b. More than 50% of the trees are deciduous (lose their leaves in the fall) **Deciduous Forest** 

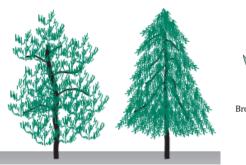
10a. More than 50% of the shrubs are evergreen (keep leaves or needles all year) **Evergreen Shrubland** 10b. More than 50% of the shrubs are deciduous (lose their leaves in the fall) **Deciduous Shrubland** 

Grassland 11a. Plants are more than 60% grasses (grass, sedges, cattails) 11b. Plants are more than 60% broad-leaved plants like clovers, ferns, flowers **Forb Community** 

#### **Examples of Evergreen Shrubs and Trees**

### **Examples of Deciduous Shrubs and Trees**











#### **Herbaceous Vegetation**

Grassland



Forb Communities



Wetland

